

### LB 406 – Lower Niobrara/Northern Knox County Region Design Workshop

October 14, 2021

Public Presentation No. 3

#### WELCOME

- Safety moment: emergency exits, 911, CPR
- Restrooms
- Refreshments
- Social distancing and available PPE

#### TODAY'S AGENDA

- Process Review
- Revised Initiatives Based on Feedback
- Discussion

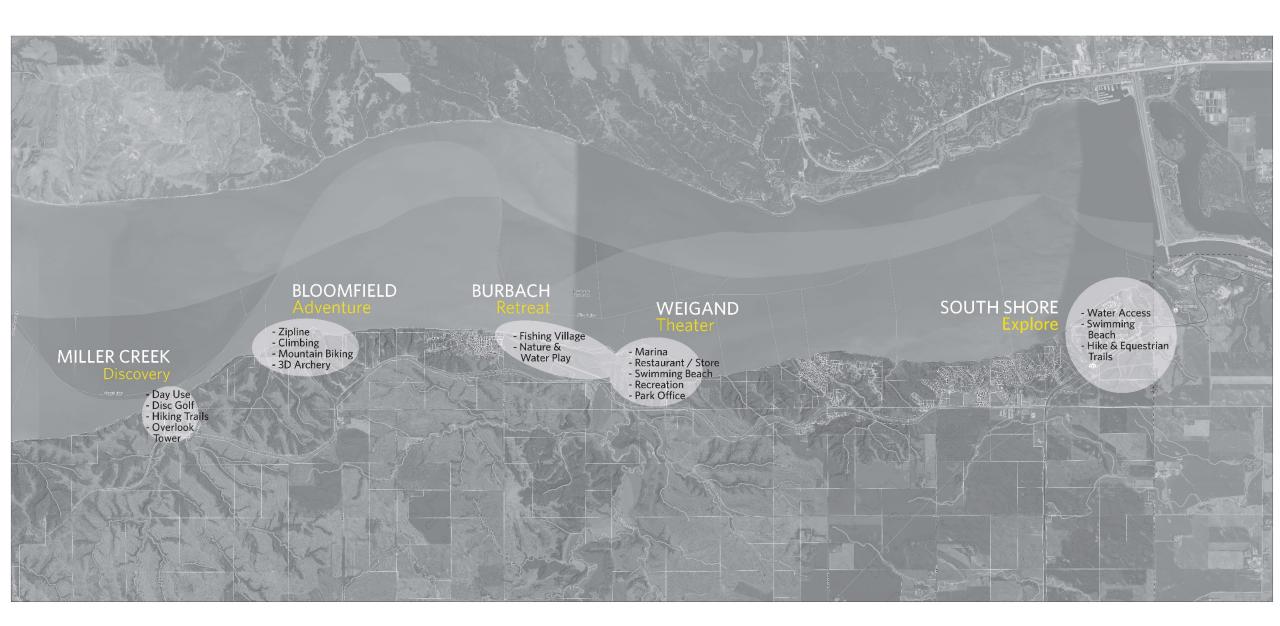


# REVISED INITIATIVES



## LEWIS & CLARK LAKE AREA

PARK CONNECTIONS & INFRASTRUCTURE IMPROVEMENTS



Plan. Preserve. Play.



Plan. Preserve. Play.



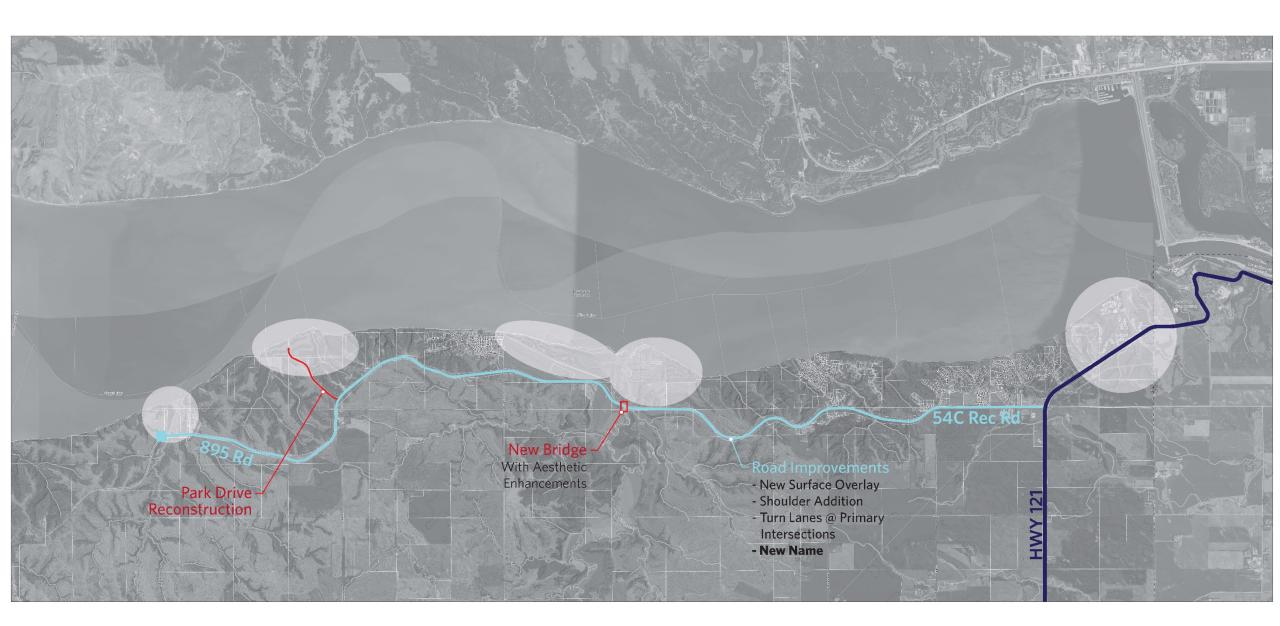








Plan. Preserve. Play.



Plan. Preserve. Play.



# MARINA & RESTAURANT

## **RESTAURANT / MARINA**

- Destination Restaurant
  - Patio Seating
- 400-1,000 Slip Marina
  - 20' 40' Length Slips
- Dual Boat Ramps
- Boat Trailer Parking
- Walking Trails
- Overlook
- Native Landscaping
- Fishing Pond













# FISHING VILLAGE AT BURBACH AREA

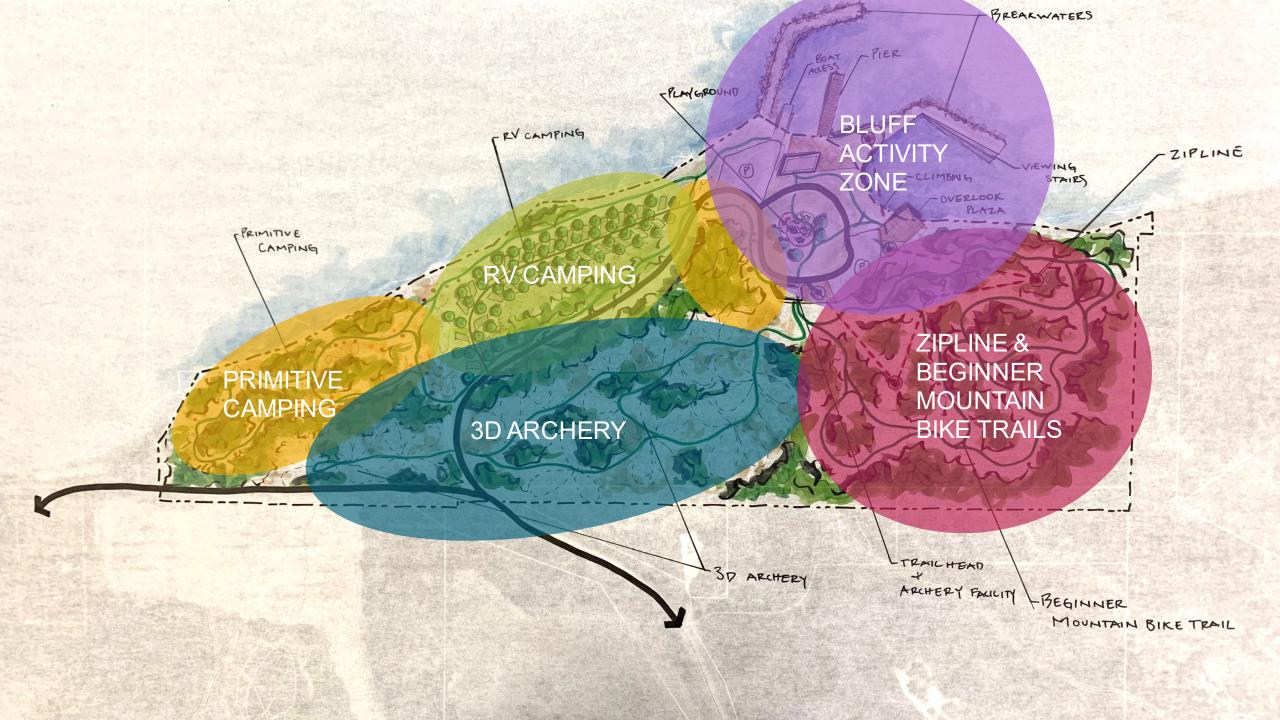






# BLOOMFIELD AREA



















## MILLER CREEK ACTIVATION



Plan. Preserve. Play.

















## NIOBRARA TOWN CENTER

### FIRST IMPRESSIONS






## **COMMUNITY DESIGN**



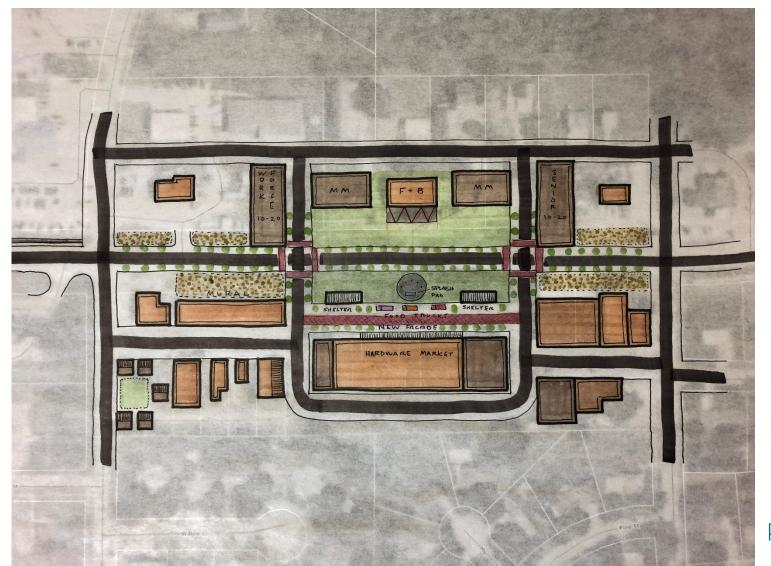


Plan. Preserve. Play.

#### **DEVELOPMENT PROTOTYPE**



## SPRAWL RETROFIT/PLACEMAKING

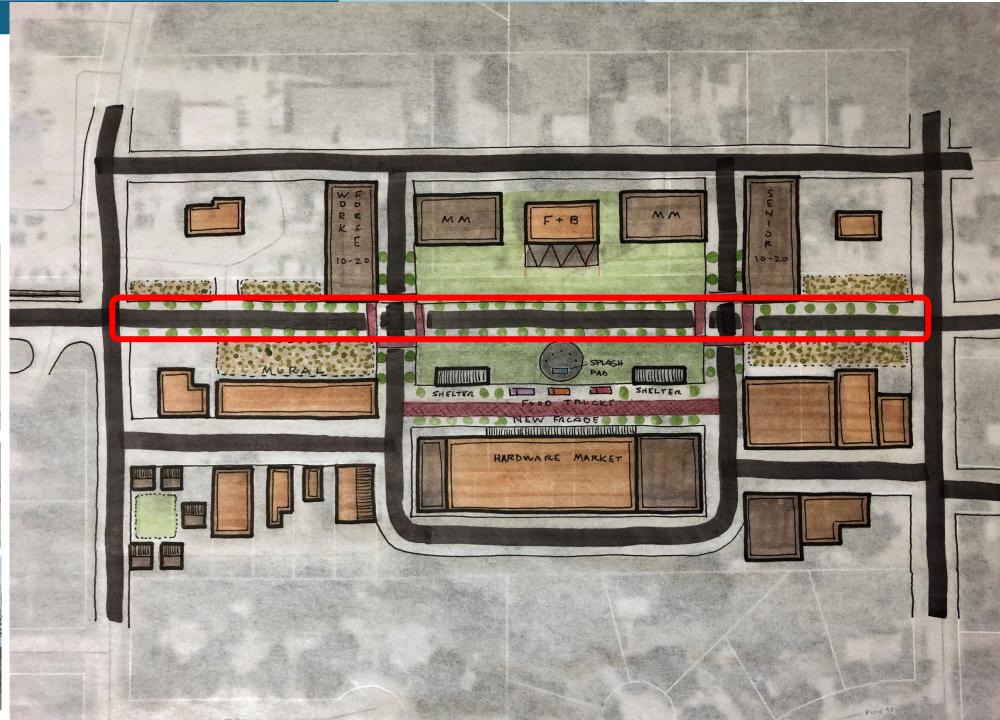


#### Context Sensitive Traffic Calming







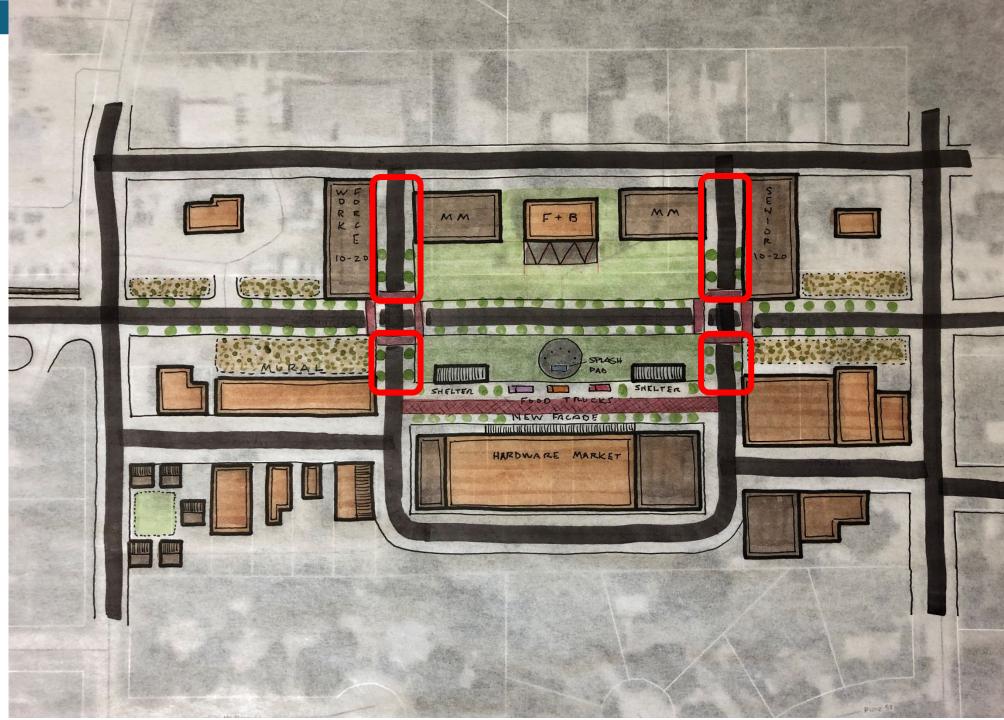


#### New Streets







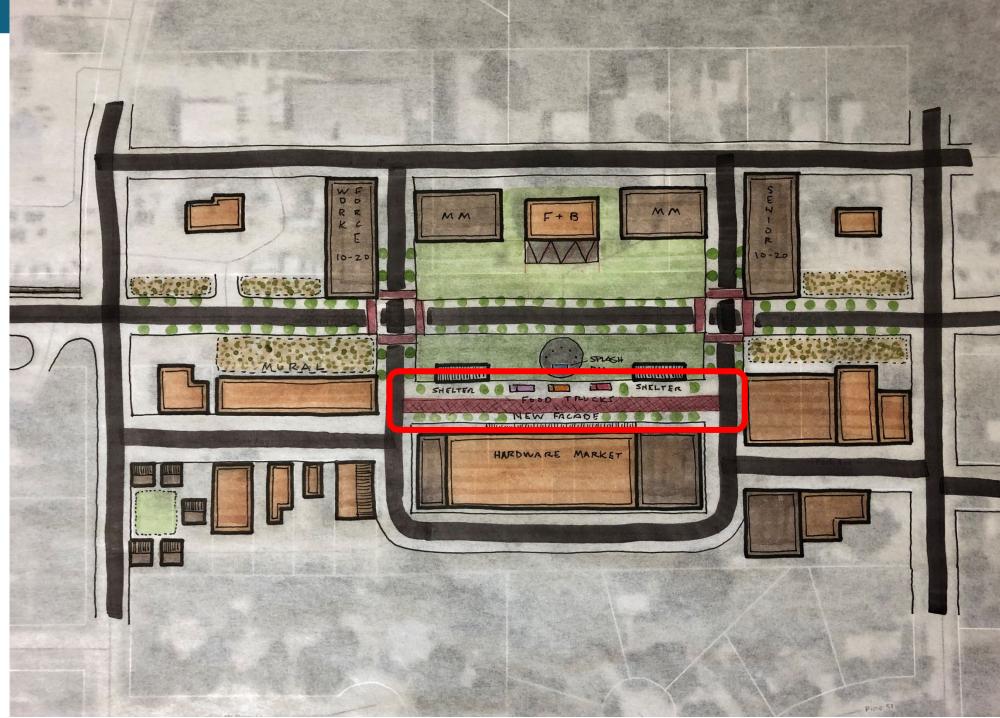


#### Shared-Space Street



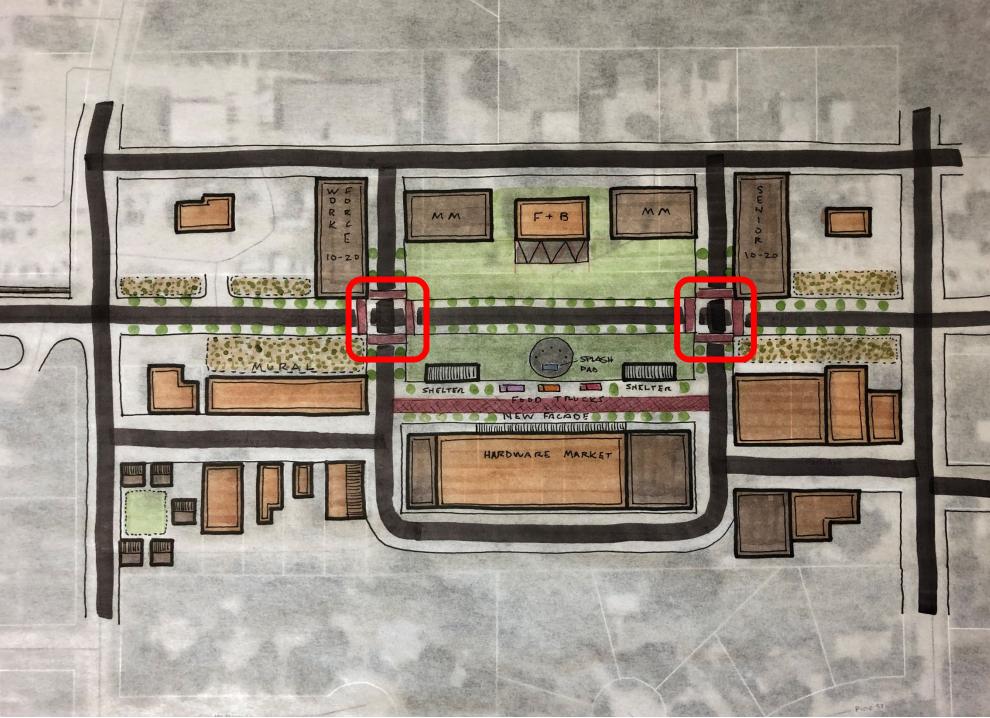






#### Crosswalks



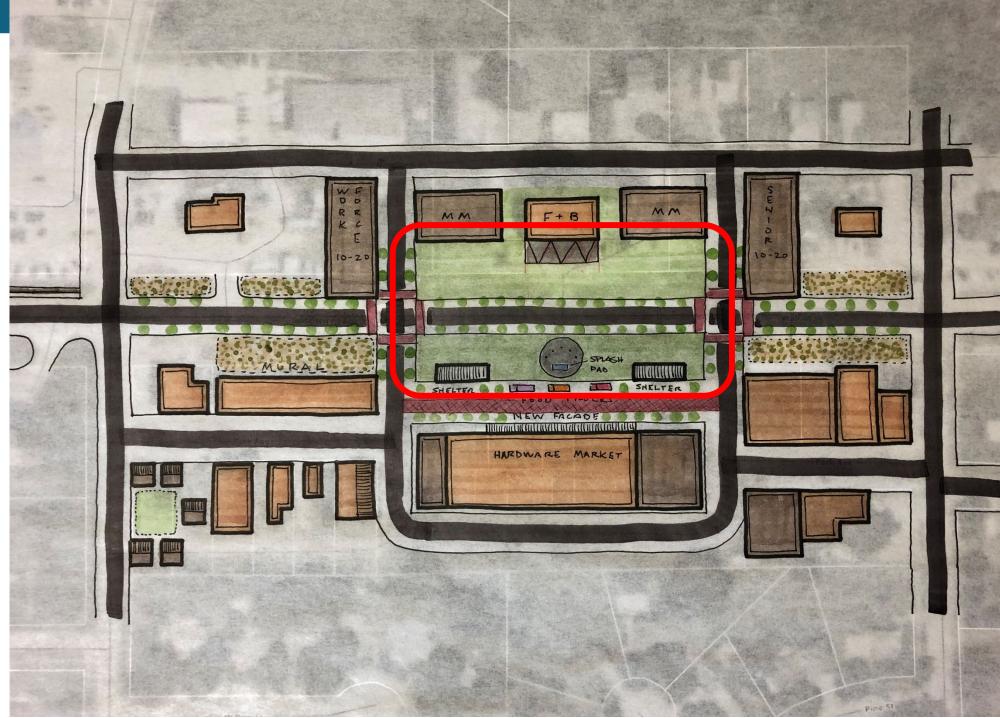


#### Parks & Open Space: Town Square





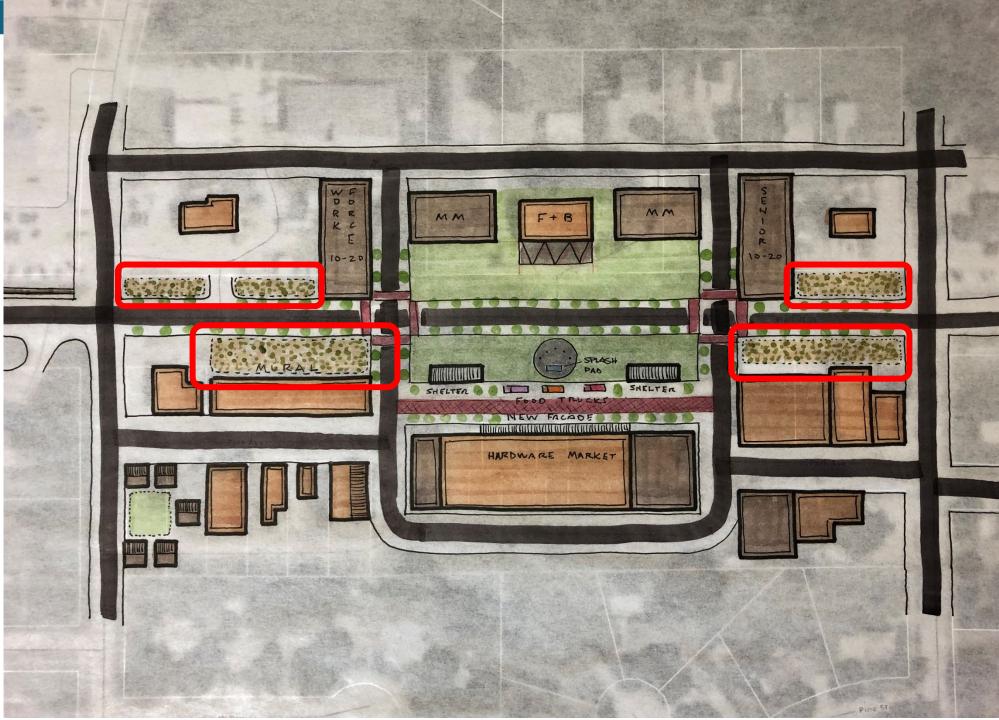




## Parks & Open Space: Natural Landscaping





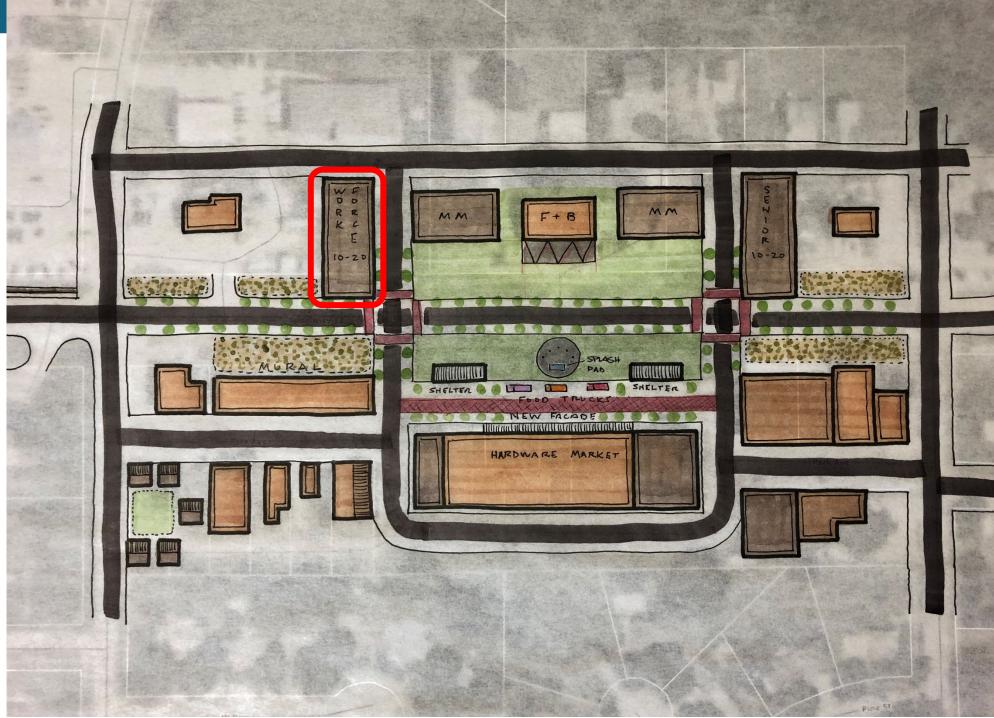


# Infill Development: Workforce Housing





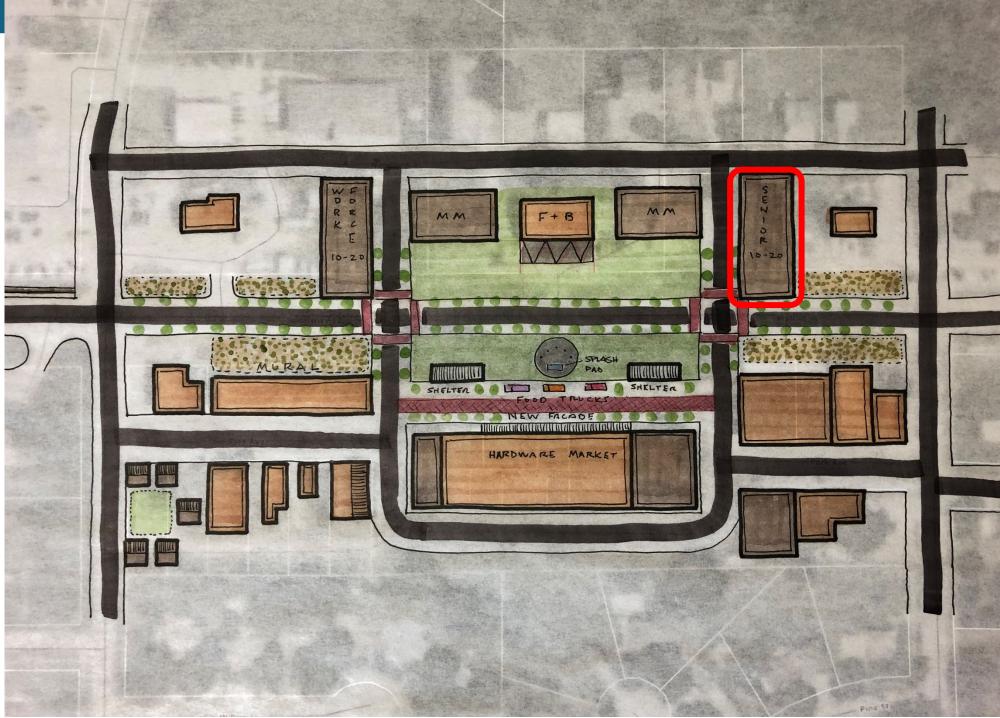




# Infill Development: Senior Housing



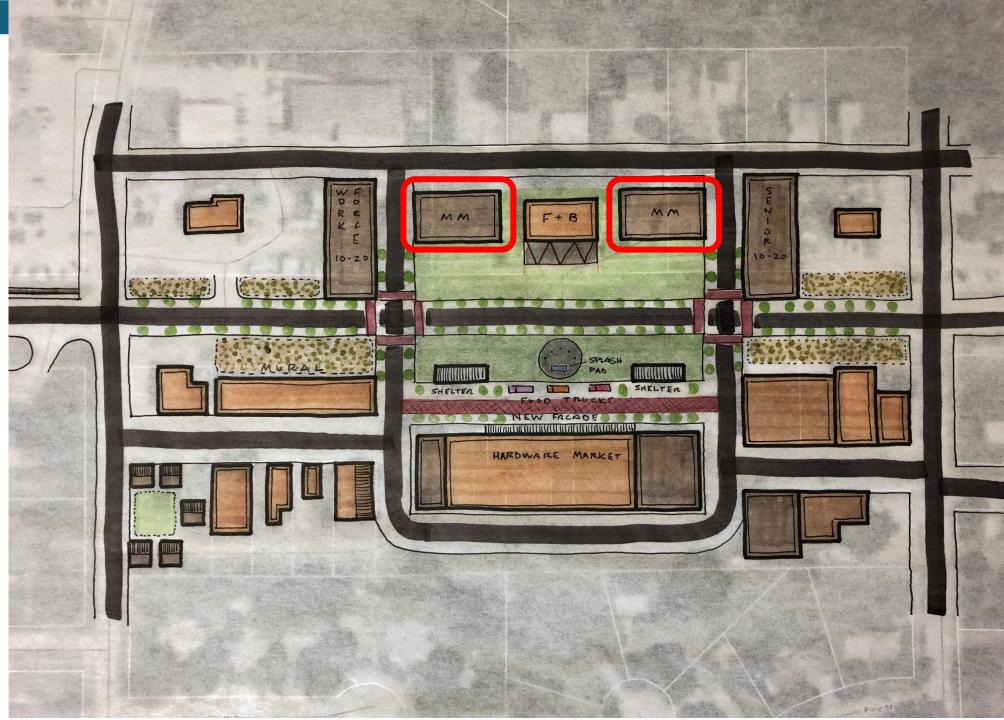




# Infill Development: Missing Middle Housing





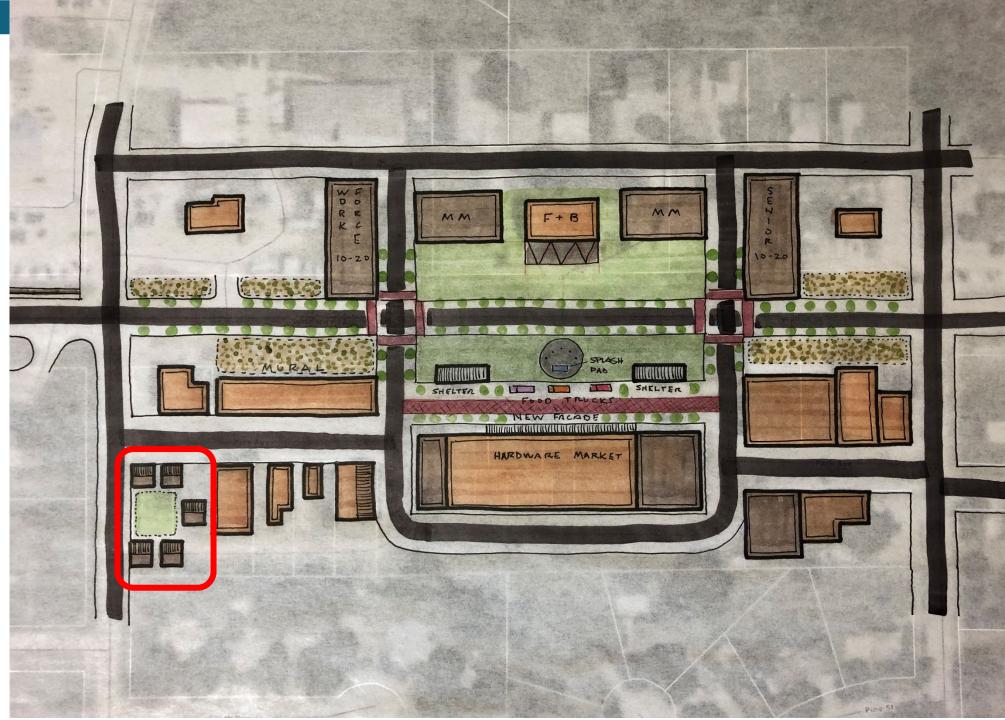


Infill
Development:
Tourist/
Seasonal
Lodging







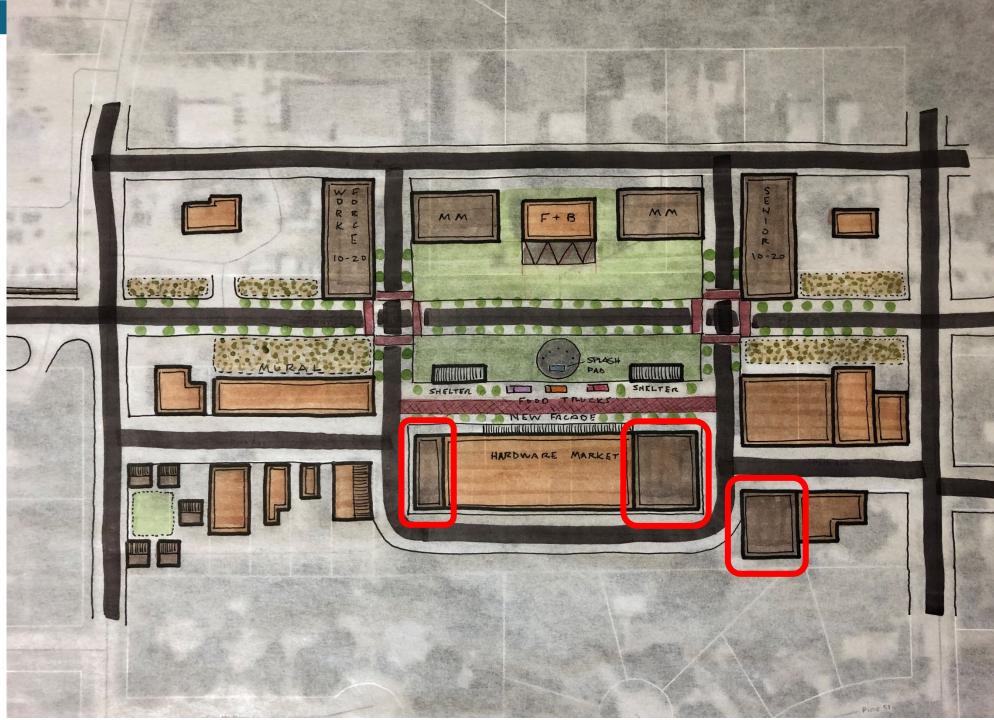


# Infill Development: Retail/ Commercial






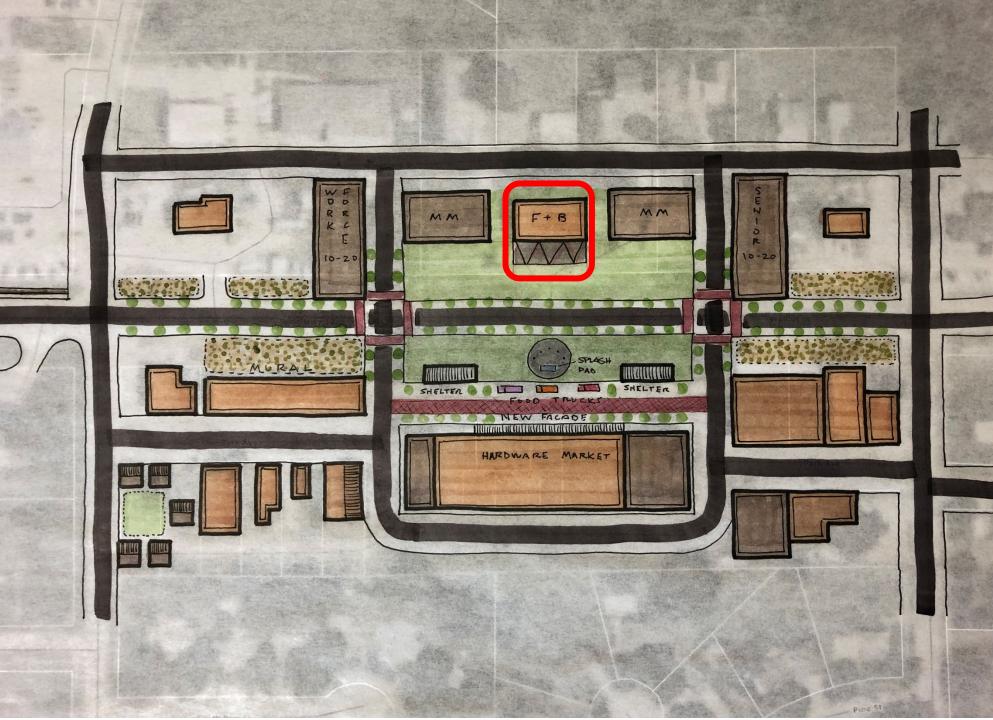




Retrofit:

Food &
Beverage and
Outdoor Dining





#### Retrofit:

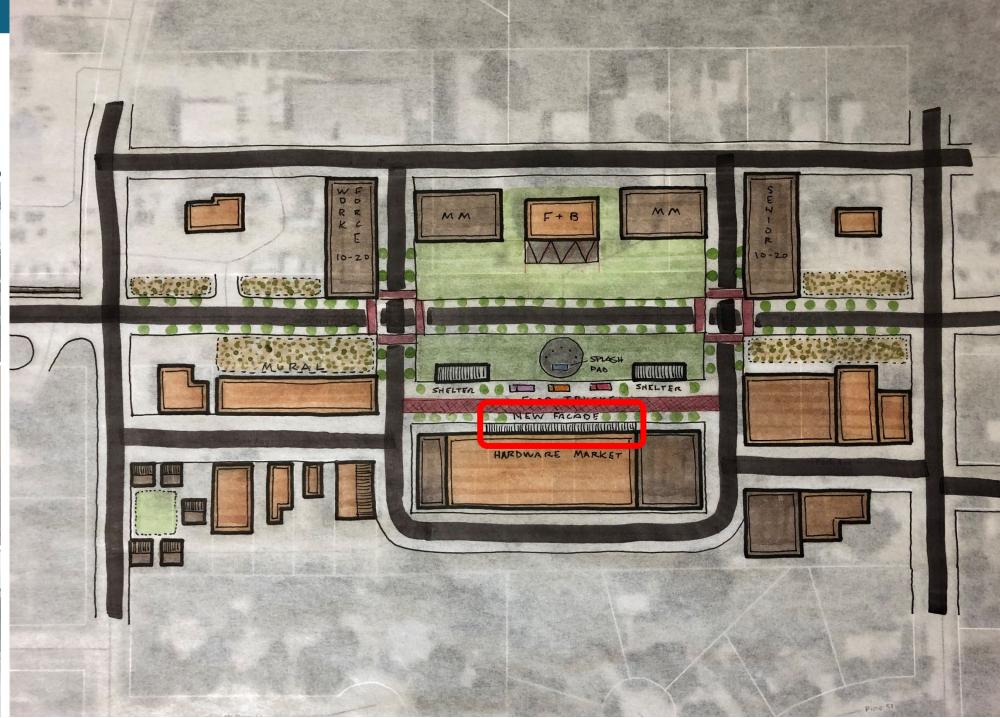
Façade

Enhancements







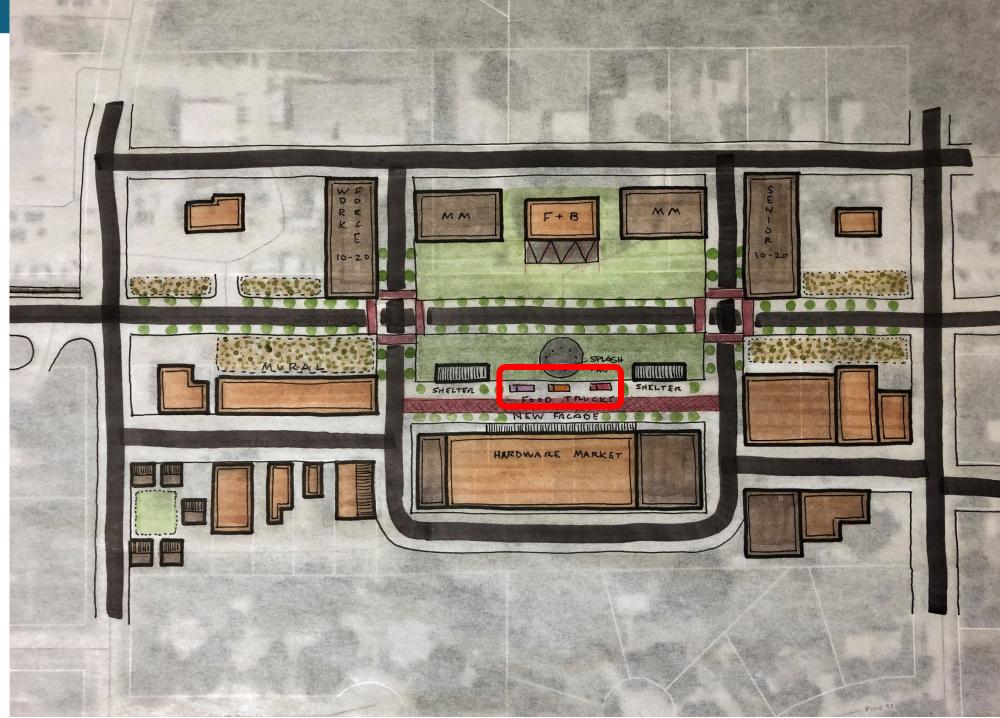


# Activation: Food Trucks







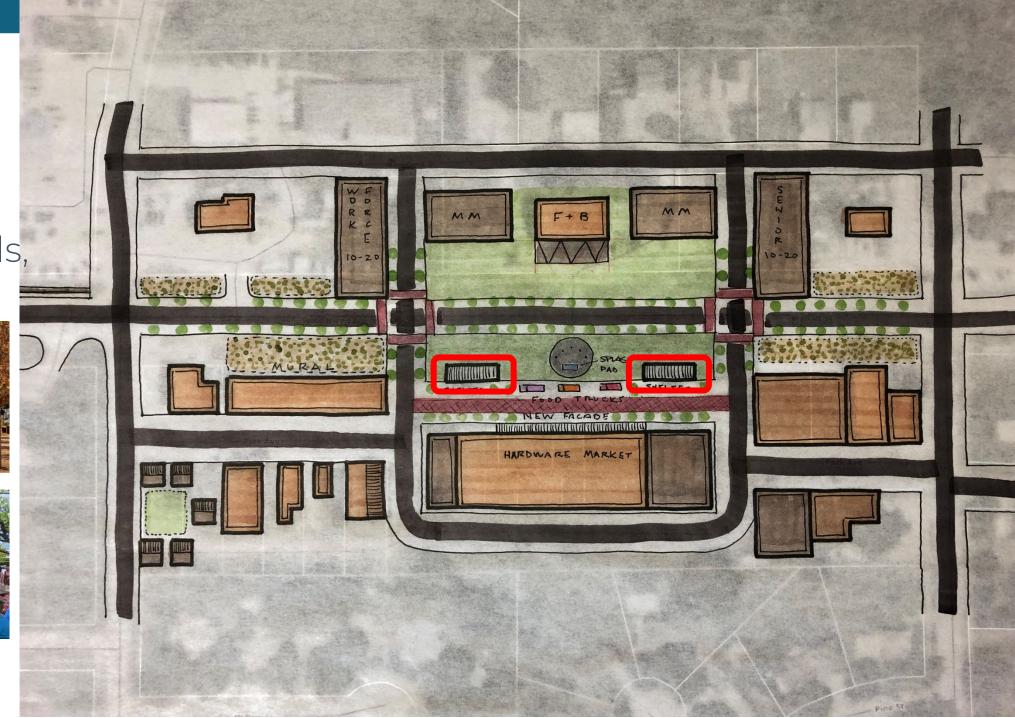


#### Activation:

Pavilions for Farmers
Markets, Food
Trucks, Festivals, etc.





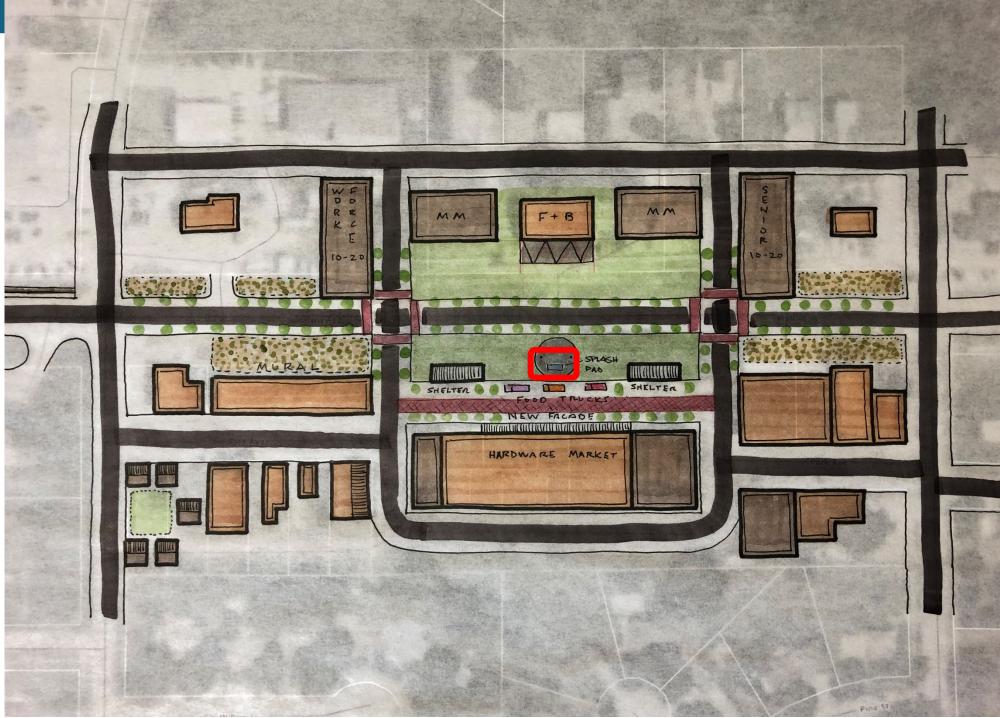


## Activation: Splash Pad











# NIOBRARA LANDING

# "FIRST CLASS" BOAT LAUNCH NEAR NIOBRARA











# NIOBRARA STATE PARK



Plan. Preserve. Play.



- "The Tie"
- Lodge & Events Center
- Park Activation



### THE "TIE"

Restoration of the bind between Niobrara Town and Niobrara State Park.

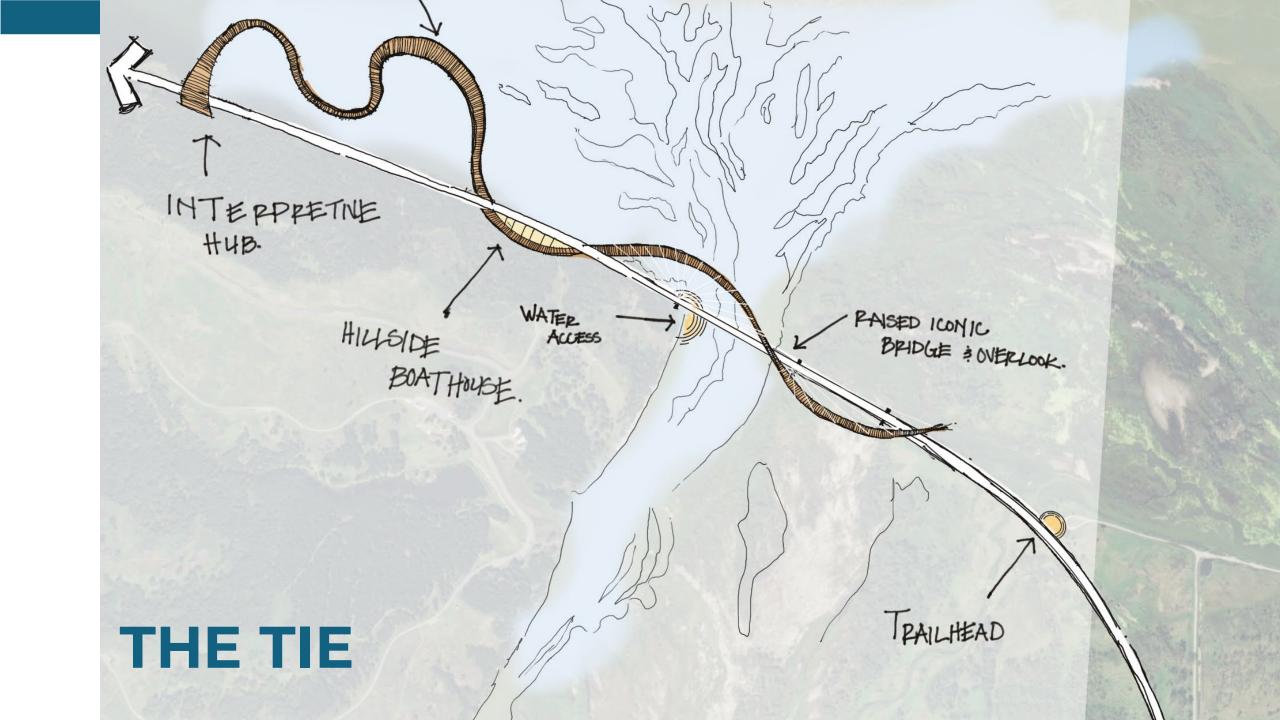
Celebrate joining (ties) of Town | Park, Cultures, River Confluence, History | Future


Iconic element visible from Highway, Niobrara, Park.

Terminus of Niobrara River activities, water access.

Connection of trails can alleviate some traffic congestion.


Designed | Engineered with sedimentation concerns.





Iconic Element – The "Tie"

Plan. Preserve. Play.





Economic Development Potential

Plan. Preserve. Play.

## THE TIE - WATER ACCESS AND CONNECTIONS












Plan. Preserve. Play.





# **LODGE + EVENTS CENTER**





#### **ATTRACTION GOALS**

Create a regional destination point in Niobrara State Park. Local, Statewide, and Beyond

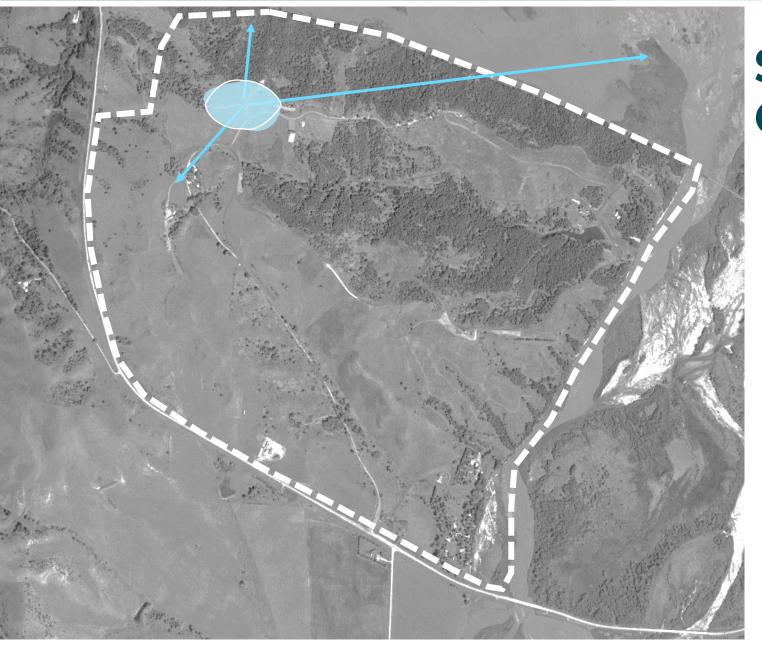
A resource for Niobrara Town and residents along Lewis and Clark Lake.

Start modestly with opportunity for expansion and growth planned.

Potential for 3<sup>rd</sup> Party ownership working with NE Game and Parks.

Weddings, Conferences, Retreats – an "All-in" Experience, with greater support for the community.

Brings Lodging and Amenities to Region.



# SITE OPTION CHARACTERISTICS

- ·Eagle View Group Lodge Site
- ·Hillside offers views, protection, activities.
- •Expansive views of river valley.
- ·Arrival sequence builds to moment.



Plan. Preserve. Play.









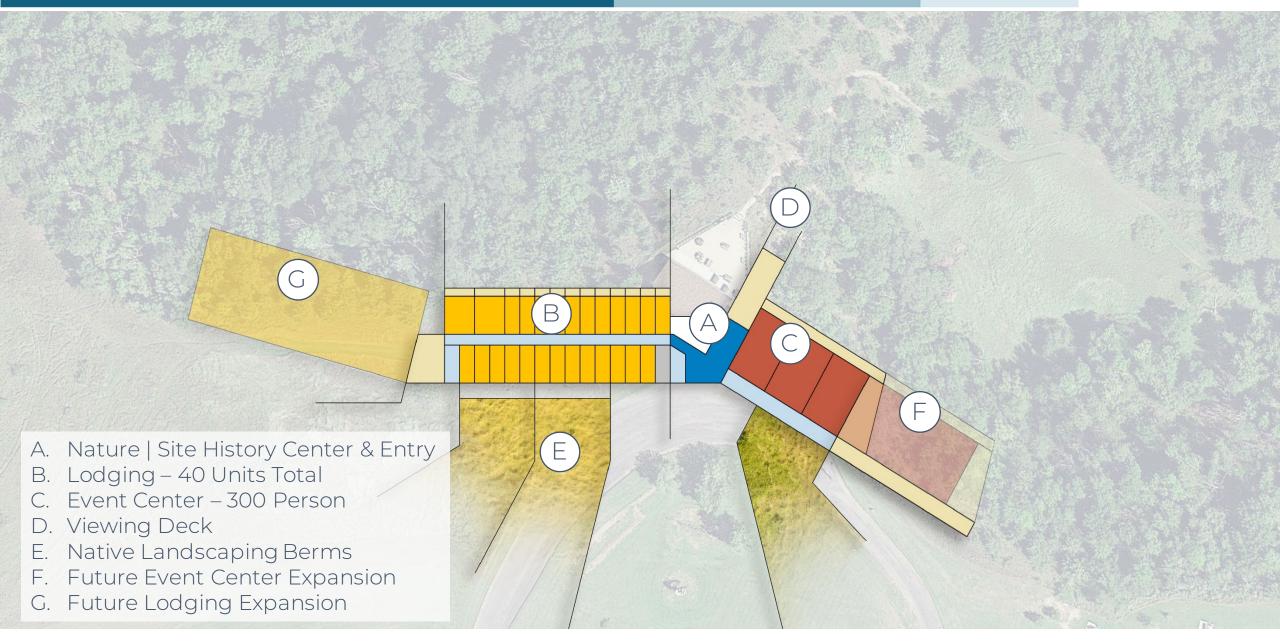
Plan. Preserve. Play.

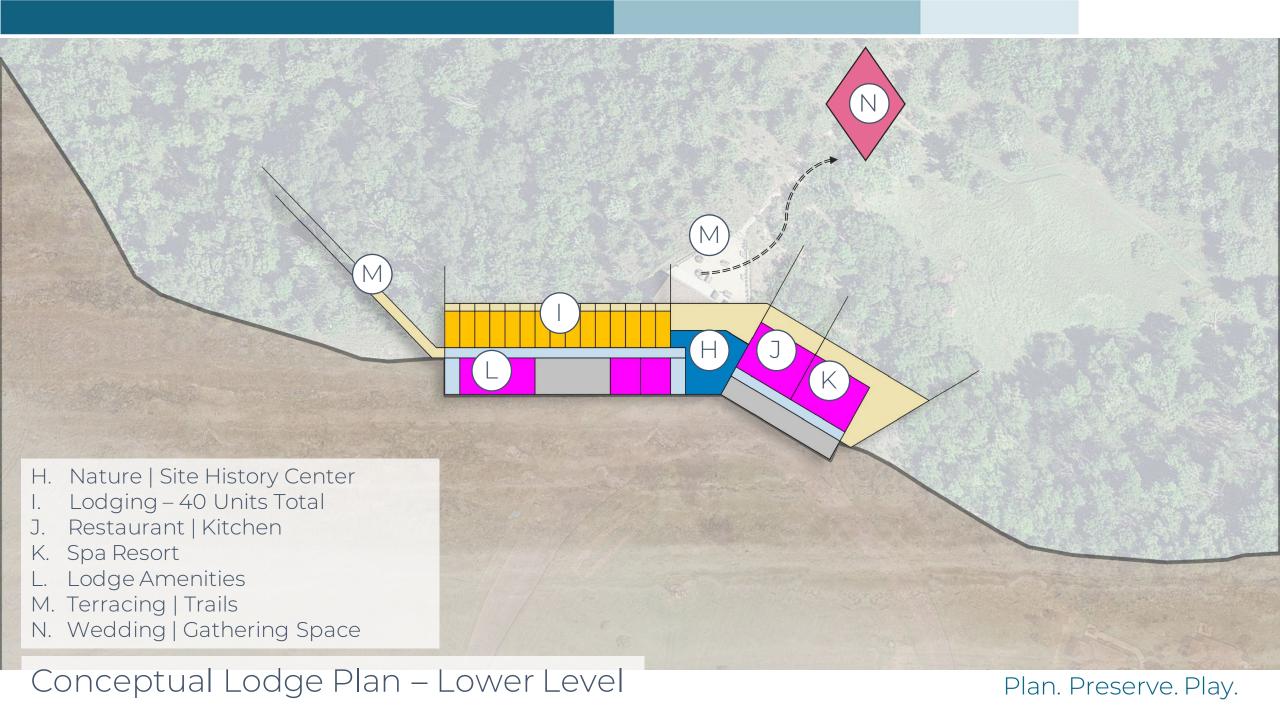






Eagle View Lodge Site – New Lodge









A. Nature | Site History Center & Entry

Plan. Preserve. Play.





B. Lodging – 40 Units Total


Plan. Preserve. Play.





C. Event Center – 300 People

Plan. Preserve. Play.



D. Viewing Deck

Plan. Preserve. Play.





E. Native Landscape Berms – Site History

Plan. Preserve. Play.





H. Nature | Site History Center


Plan. Preserve. Play.





I. Lodging – 40 Units Total






J. Restaurant and/or Catering Kitchen


Plan. Preserve. Play.





K. Spa Resort

Plan. Preserve. Play.





L. Lodge Amenities

Plan. Preserve. Play.





M. Trail Connections and Hillside Terracing

Plan. Preserve. Play.





N. Hillside Wedding | Gathering Space

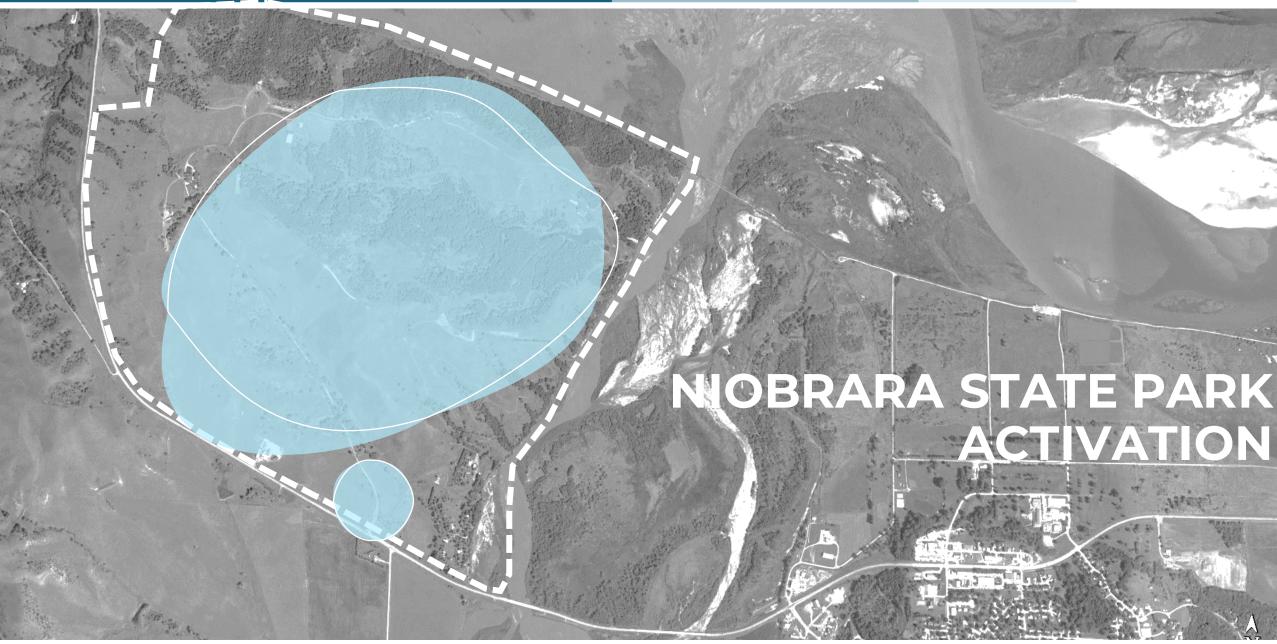
Plan. Preserve. Play.





Plan. Preserve. Play.





Plan. Preserve. Play.

#### PARK GATEWAY IMPROVEMENTS



- A NEW PARK OFFICE / VISITORS CENTER
- B UPDATED KIOSK
- © RAMMED EARTH
- D RELOCATED HISTORICAL PARK SIGNAGE
- (E) CULTURAL PAVILION
- (F) NATURAL PLAYGROUND
- (G) SHORT GRASS PRAIRIE
- (H) VISITOR PARKING
- (I) RV PARKING

# **GATEWAY & ENTRY EXPERIENCE**



### PARK GATEWAY IMPROVEMENTS



Plan. Preserve. Play.

### **ENTRY SEQUENCE IMPROVEMENTS**





- Increase excitement along entrance drive of park
- Increased variety in natural landscape
- Introduced bison herd
  - Ponca Tribe Collaboration
- Added markers and visual features

## **DAY USE ACTIVITIES**
















### **DAY USE ACTIVITIES - WATER**



#### **DAY USE ACTIVITIES - WINTER**







#### DISCUSSION AND FEEDBACK

- In-person attendees
  - Sticky notes and pin-ups
  - Survey
- Online attendees
  - Questions/comments in the chat
  - Designers will answer
  - Online comment form at planpreserveplayNE.com

#### WEBSITE

• Information about the project, as well as a comment form, can be found at <a href="https://www.planpreserveplayNE.com">www.planpreserveplayNE.com</a>.





# THANK YOU!

www.planpreserveplayNE.com